10A: East Coker Parish Council Minutes 1896-1971

Source: South West Heritage Trust (SWHT)

References: D/PC/Cok.e/1/2/1 - 10

SHC D/PC/Cok.e/1/2/1

7 July 1896

was postponed. The clerk was directed to with morRumsby asking Jum to cut, a hedge leading from Cheepolake towards Burton

SHC D/PC/Cok.e/1/2/2

4 November 1899

the Chefyn. Give requested the Connict hermiteson to after & divert the road through Theeps leight was anaminently apreced to,

SHC D/PC/Cok.e/1/2/3 20 May 1925

Sheeplake have. In Coumples informed the meeting that a tracing of the old roadway was being prepare by me Somey for the Country Council.

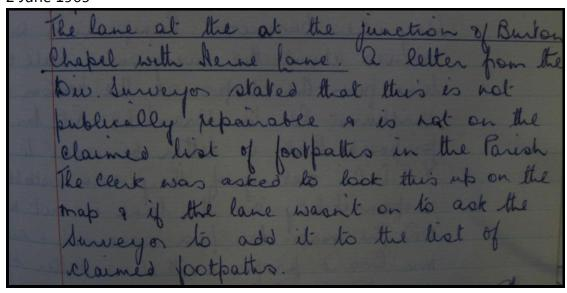
SHC D/PC/cok.e/1/2/4 19 December 1950

3. SURVEY OF PUBLIC RIGHTS OF WAY.

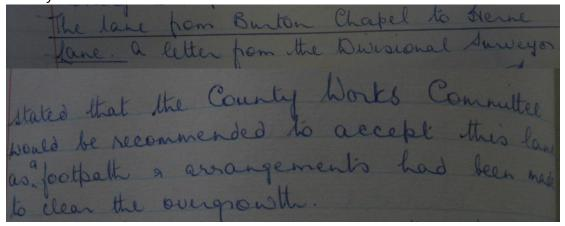
Prop: Mr. A. Board that all Paths remain as on original Parish map Sec by Mr.R.A. Cornelius and carried.

Parish map Sec by Mr.R.A. Cornelius and carried.

SHC D/PC/Cok.e/1/2/5 2 June 1965



SHC D/PC/Cok.e/1/2/6 14 July 1965



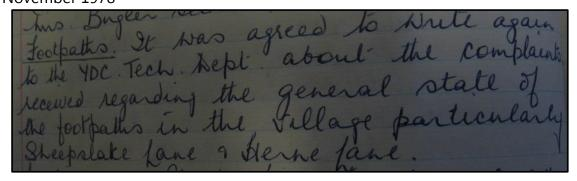
SHC D/PC/Cok.e/1/2/7 11 August 1971

Dame plate by Dorth lodge. a letter poom the Y.R.D.C. said when muss. Thandsley was contacted for permission to erect the sign longlands lane, she said the name of the lane is sheepslake lane of this is the name preferred by the local residents. It was agreed that a letter be sent that the name longlands lane had been decided by the P.C. after much thought of Sheepslake lane applies only to the lane from Sheepslake House to the footpath leading to there have. Three of the four residents approached are agreeable to the name longlands lane of the P.C. see no reason why the correct name should not be used.

10 October 1971

Jane by North Jodge. a letter had been sent to hm. P. Mitchell stating that I maps - one dated 1888 confirmed that sheepslake lane is the path which runs at right angles from longlands lave to Burron Chapel or the P.C re affirmed that the lane in question should be called longlands lane.

SHC D/PC/Cok.e/1/2/8 8 November 1978

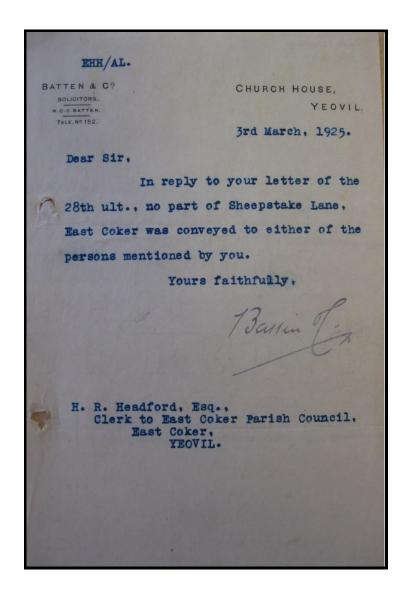


10B: East Coker Parish Council Correspondence

Letter to Clerk, 3 March 1925

Source: SWHT

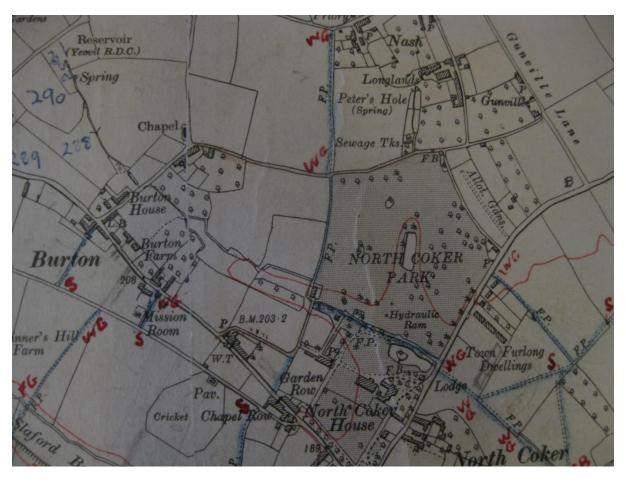
Reference: SHC D/PC/Cok.e/6/4/1



10C: East Coker Parish Council Footpath Map 1928-1933

Source: SWHT

Reference: SHC D/PC/Cok.e/6/4/1



Note: application route is shaded brown.

10D: Definitive Map and Statement Preparation Records

Source: SWHT

Reference: SHC D/PC/cok.e/4/1/17

do.	9/46	B.R.	From end of County road at sewage tanks, west along lane to County road by chapel.	90NW
do.	9/47	B.R.	From County road at Foxhole east along Dunnock's Lane to County road (Pavyotts Lane).	90 NW
do.	9/48	F.P.	From path 9/35 south to County road just west of Garden Row.	90NW
do.	9/49	CRF.	From end of County road by Naish Priory, west and south-west to spot height 233 on County road.	(90 NVV (89 NE
do.	9/50	CRF.	From County road by chapel, north along Chapel Lane, thence east to Nash Lane.	(90NW)
do.	9/51	CRF.	From County road at Placket, north-west along Placket Lane to unclassified road by Furzy Knap.	GONW
do.	9/52	CRF.	From County road at Placket west to Gunville Lane.	90NW
ngton 1	Mandeville	F.P.	From County boundary as continuation from Dorset north to join path 10/32 south of Romsey Farm.	,
do.		F.P.	From junction of paths 10/31 and 10/28, south around Ashland Coppice, along lane past Coal Pit Coppice, thence west to join path 10/32.	s
	x 62 9	i map.	- 2 -	

10E: Yeovil Rural District Council Minutes 1899-1900

Source: SWHT

Reference: SHC D/R/yeo/2/2/3

6 November 1899

East Ecker tepair of Sheepslake	improve and repair Sheepslake Lane, East Coker
Lane	by straightening it and raising the road and putting a culvert under it was but the
	M. Teasse) accepted with thanks.

Surveyor's Report, 8 October 1900

gentlemen. I beg to report that the improvements (1) adepted.
to the lane at Sheepslight, North Could, are thanks to
completed according to the plans that vefore chapying
and sanctioned by this Council. The lane is now
open to the public and gives great satisfaction, as
the distance has been shartened by the lane
bung made straight; the hill lowered, and
the roadway widered. The entire expense has
been borne by G. J. Chafyn Grove . Esq.

10F: Yeovil Rural District Council Works Committee Minutes 1924-1928

Source: SWHT

References: SHC D/R/yeo/3/1/7 1922-1925 & D/R/yeo/3/1/8, 1925-1928

D/R/yeo/3/1/7

19 December 1924

19th December, 1924.

MAT COKER : ROAD FROM HUNTER'S LODGE TO BURTON :

The Best Coker Perochiel Committee having complained of the condition of this Road, the Clerk was directed to communicate with the Berk of the Perce for the County of Somerset and endeavour to ascertain the conditions upon which Quarter Sessions, some 25 years ago, consented to the Diversion of this Road, as possibly the same might throw some light upon the question of who was liable for the repair of the Road.

16 January 1925

2. EAST COKER: ROAD FROM HUNTER'S LODGE TO BURTON:
A letter was read from the Clerk of the Peace for the County of

A letter was read from the Clerk of the Peace for the County of Smerset, stating that an Order was made at the Michaelmas Quarter Ressions 1899 for the stopping up of a footway commencing at a point close to the North West corner of North Coker Park and running in a morth westerly and northerly direction to the Highway adjoining Nash Ruse. There was nothing in this Order as to liability for the Takeep and maintenance of the bridleway.

Mr. Crumpler stated that the footpath referred to in this Order so not the one under consideration at the last Meeting, and the breyer was instructed to prepare a plan showing the road in question to enable the Clerk to communicate with the Clerk of the Peace again.

SHC D/R/yeo/3/1/8

12 February 1926

EAST COKER - ROAD FROM HUNTER'S LODGE TO BURTON:

A communication was read from the East Coker Parochial Committee, enquiring whether any decision had been arrived at as to the liability for the up-keep and repair of this Road.

The District Surveyor presented a letter he had received from the Clerk to the County Council, stating that he was unable to find any Order of Quarter Sessions dealing with the Lane referred to, but that it was very lanlikely that any Order would contain a direction as to the liability for maintenance of a substituted Highway.

The Clerk was instructed to inform the Parish Council accordingly, and to add that the District Council could not admit liability for the repair of the Lane.

15 May 1934

(B) EAST COKER:

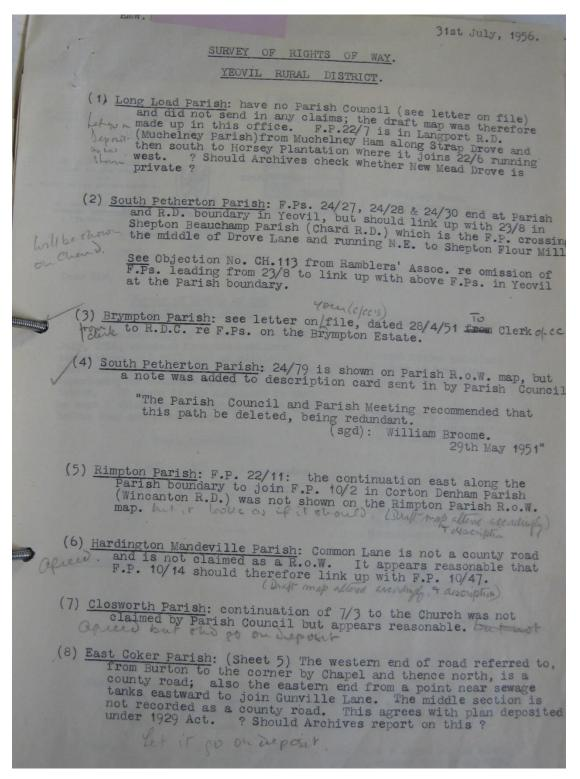
The East Coker Parish Council, with a letter dated 15th May, 1934, forwarded a map of East Coker Parish with the footpaths claimed as public Rights of Way marked thereon.

This was noted.

10G: Yeovil General File: Survey of Rights of Way 1956

Source: SCC

Reference: RW/Gen 5



Note: pencil note below final paragraph reads, "Let it go on deposit".

10H: East Coker Parish File 1965

Source: SCC

Reference: RW/5/45

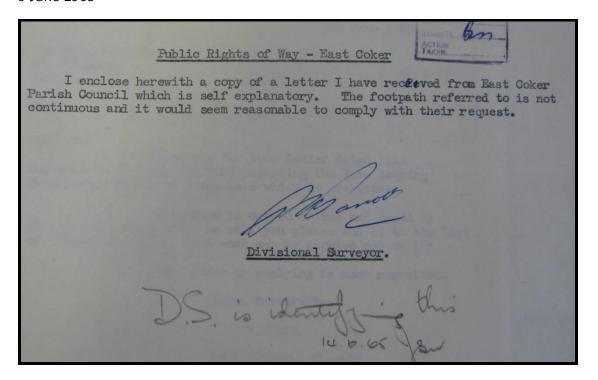
5 June 1965

Dear Sira

Thank you for your letter dated 24th September 1964, ref.4/08 (DS) regarding the lane leading from Burton Chapel to Herne Lane which is overgrown.

This lane is marked on the map owned by this Council dated 1933, so will you please add it to the lof claimed footpaths, that work may be carried out on it.

9 June 1965



21 June 1965

Public Rights of Way - East Coker

Further to my memorandum of the 9th June, I have now received confirmation from the Clerk to the East Coker Parish Council that the footpath that they wish to include is that one leading due east from Burton Chapel (Somerset Sheet Morth West). This footpath crosses 9/35 and continues eastward to join the County unclassified road near the sewage tanks.

The Parish Council have also requested that a further section of footpath be taken over. This footpath runs from the south-west corner of North Coker Park (Somerset Sheet XC North West) from the point where footpath 9/35 turns south-east. You will see from the Ordnance Sheet that a track runs from this point for a short distance south, then for a short distance west, joining the Class III road near Bench Mark 203.2. It is this section of track that the Parish Council wish to be included as a footpath.

29 June 1965

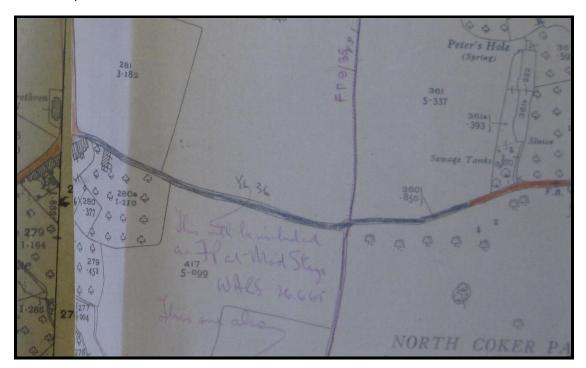
In reply to your letter dated the 21st June, 1965, I have verified that the two ways referred to were not claimed by the Parish Council in the original survey. There has however been an objection lodged to their omission as footpaths and the Committee will be recommended to accept them as such. I shall be obliged if you would treat them as such and carry out any clearance of surface growth. Please charge the work to code 9/1.

30 June 1965

Survey of Rights of Way Parish of East Coker YL.36

I am writing to inform you that I propose to advise the surveying authority to add a public footpath to the Draft Map in this case.

Undated plan



Note: pencil note below final paragraph reads, "This will be added at Mod stage WARS 26/06/65".